

Staff Report Annexation

Case #: Z-2023-10-00128

Attachments: Staff Report, Application, Tax Assessor Letter, ROV Letter, Survey, Legal Description, Site Photos,

Aerial Map, Zoning Map

Public Hearing: Thursday, November 9, 2023

City Council Introduction: Tuesday, November 28, 2023 (originally) – moved to January 9, 2024

City Council Final: Tuesday, January 23, 2024

The City Council may choose to introduce this annexation with the zoning of RS-5 if there is a desire to use single-family zoning. The property owner's intent is to build sing-family homes, and he agrees to RS-5 zoning. The land surrounding this parcel that is outside of the city limits doesn't have a zoning category.

If so desired, the ordinance would read:

Introduction of an ordinance to approve an annexation request by James Marshall (Z-2023-10-00128) to annex 0.747 acres located on Tranquil Trace per survey by Max Bodin, Inc. dated 10/05/23; to be zoned RS-5. (District 4)

City Council Request (Original Ordinance): Introduction of an ordinance to approve an annexation request by James Marshall (Z-2023-10-00128) to annex 0.747 acres located on Tranquil Trace per survey by Max Bodin, Inc. dated 10/05/23; to be zoned RM-2. (District 4)

Site Information:

Location (Address): Tranquil Trace

Council District: City Council District 4

Existing Zoning: RM-2

Future Land Use: Low Density Residential

Existing Land Use: Vacant Land

Site Description: 0.747 Acres

Adjacent Land Use and Zoning:

<u>Direction</u>: <u>Land Use/Zoning</u>:

North Vacant Land Outside City Limits
South RM-2 Single Family Residence
West RM-2 Single Family Residence
East RM-2 Single Family Residence

Additional Information:

After annexation, applicant plans to subdivide the parcel into three (3) single-family lots. Zoning of RM-2 is the same as adjacent parcels and surrounding area.

Public Hearing:

For: Sergio Mesa represented James Marshall (Marshall was in Canada and joined via phone).

Against: Jerry Moore owns a home on Tranquil Trace and wanted to be sure that what would be built would be single family homes like what is in the area instead of duplexes or something else. Mesa confirmed that Marshall would be building single-family homes, and Moore said that was acceptable.

Commission Recommendation:

Motion by: Trey St. Romain to recommend an annexation request by James Marshall (Z-2023-10-00128) to annex 0.747 acres located on Tranquil Trace per survey by Max Bodin, Inc. dated 10/05/23; to be zoned RM-2. (District 4)

Seconded by: Trey Tycer

For: Monica Perez, Trey St. Romain, Trey Tycer, Ron Matthews

Against: None Abstain: None

Absent: Kylan Douglas

If Council wishes to Use RS-5, then the ordinance should read:

WHEREAS, on November 9, 2023, the Hammond Zoning Commission held a public hearing and recommended approval of an annexation request by James Marshall (Z-2023-10-00128) to annex 0.747 acres located on Tranquil Trace per survey by Max Bodin, Inc. dated 10/05/23; to be zoned RM-2. (District 4).

WHEREAS, on January 9, 2024, the City Council introduced this annexation request to be zoned as RS-5. On January 23, 2024, the City Council held a public hearing on this same annexation request with the zoning of RS-5.

NOW, THEREFORE BE IT ORDAINED, the Hammond City Council approves an annexation request by James Marshall (Z-2023-10-00128) to annex 0.747 acres located on Tranquil Trace per survey by Max Bodin, Inc. dated 10/05/23; to be zoned RS-5. (District 4).

Original Ordinance to Read:

WHEREAS, on November 9, 2023, the Hammond Zoning Commission held a public hearing and recommended approval of an annexation request by James Marshall (Z-2023-10-00128) to annex 0.747 acres located on Tranquil Trace per survey by Max Bodin, Inc. dated 10/05/23; to be zoned RM-2. (District 4).

NOW, THEREFORE BE IT ORDAINED, the Hammond City Council approves an annexation request by James Marshall (Z-2023-10-00128) to annex 0.747 acres located on Tranquil Trace per survey by Max Bodin, Inc. dated 10/05/23; to be zoned RM-2. (District 4).

DUCUSIGN ENVENUE ID. ECEDO430-EEEF-4020-DDZ 1-3EDAEDUSSU IZ	TONAL USE, OR INITIAL ZONING
CITY OF HAM 219 E ROBERT ST. HAMMOND, LA 78401 / PHO FILING DATE: 0/ 2/2/3	IMOND
The next Zoning Commission Meeting will be held on Chambers, 312 E. Charles Street. Application to be submitted schedule. This Application for: REZONING CONDITIONAL OST ON ITTIAL ZONING/ANNEXATION	
	50.00 (Fees are not refundable based on decisions) rawn before first newspaper notice is filed.
SITE ADDRESS: Macania &	ASSESSMENT # 4836405
STREET # & STREET NAME	22 T65-R7E
PROPERTY OWNER NAME: MICHAEL First Name	D. LAMONTE MI Last Name
Owner Address: Y.O. Street Number Or Cell #:	MTMBM LA 10451 (9B5) 507-4175
PLEASE READ AND	SIGN BELOW
APPLICANT NAME: JAMES R. First Name MI COMPANY NAME: Applicant Mailing Address: 45542 TRANSP	MARSHAU Led Name GOWNER GOTHER TERE Hammond LA FOYOR
Street Name Street Number	Coll #: (416) 524 - 0466
PERMIT INFO-ADDITIONAL INFO PRESENT ZONING: MX-N MX-C MX-CBD C-N RS-3 RS-5 RM-2 RS-8 RS-11 RM REQUESTED ZONING:	-3 RP RS-11.A S-1 S-2 SC 100 150 1
MX-N MX-C MX-CBD C-N RS-3 RS-5 RM-2 RS-8 RS-11 RM REASON FOR REZONING:	C-H C-R I-H I I-L 1-3 RP RS-11.A S-1 S-2 SC
SPOT ZONING NOTE: Rezoning of a lot or parcel of lan surrounding uses and not for the purpose or effect or furthed discouraged in Hammond	d to benefit an owner for a use incompatible with wing the comprehensive zoning plan. Spot zoning is
I/We being the legal owner(s) request zoning of any property from understand and agree to abide by the zoning restrictions for a any covenants or restrictions and deeds governing this property.	a District to a District. I/We fully District. I am including with this application a copy of
If there is more than one owner or a corporation is the owner of the corporation must sign. If conditional zoning, submit in writing an applying for an area or block zoning furnish a map of area or block owners in the area (including their addresses).	explanation for this request on separate sheet. If you are and a petition signed by at least 50% of the property
ALL INFORMATION ON THIS APPLICATION MUST BE COMP DOCUMENTS RECEIVED <u>BEFORE</u> THIS APPLICATION WILL HAMMOND ZONING COMMISSION.	LETE, ALL FEES PAID, AND ALL REQUIRED BE ACCEPTED ON THE AGENDA FOR THE CITY OF

10/10/2023

CHECK# CASH D DATE PAID / /

CITY PLANNER DATE
FOR OFFICIAL USE

DATE 10/10/2023

DATE

Ravised 03/01/2014

AMOUNT PAID \$___

TOUR STONATURE

8499WHER(S)SIGNATURE



Joaquin "JR." Matheu

Tangipahoa Parish Assessor

Honorable Pete Panepinto

Mayor, City of Hammond

310 East Charles St.

Hammond, La 70401

RE: City of Hammond - Proposed Annexation (.75 Acres Lamonte Assessment # 4836405)

ANNEXATION CERTIFICATION

I Kevin B. Raiford Chief Deputy Assessor for the Parish of Tangipahoa, State of Louisiana, do hereby certify that there are no resident property owners for the below described property to be annexed.

A parcel of land located in Section 22, Township 6 South, Range 7 East, Tangipahoa Parish, State of Louisiana, Containing .75 acres. Assessment # 4836405

I further certify that the Petition for Annexation has been signed by the owners of the property to be annexed.

Signed in Hammond, Louisiana this 3rd day of November, 2023

Kevin B. Raiford, CLDA

Chief Deputy Assessor

Tangipahoa Parish Assessors Office

ANNEXATION by PETITION FORM

Page of									
	In accordance with Louisia	na R.S. 33	3:171, e	t seq., v	ve, the undersigned, agree to the annexation i	nto and making a part	t of the City of Hamme	ond, Parish of	f Tangipahoa
Louisiana, the lot(s) and/or parcel(s) described as follows: 0.75 ac Tranquil Trace Section 22, T6S-R7E									
-									
We designate, (if applicable)	Patricia Lamonte			50		as Chairman to	act for the signers of the	vis patition in	all matters
we designate, (if applicable)	(full name)				(residence address)		ict for the signers of the	ns pennon m	an maners.
Signature of Voter/Property Owner NOTE: A person who is unable to w person circulating the petition shall a person in the presence of two witness their names as witnesses to his mark.	affix the name of the incapacitated ses who must also date and sign	Date of Signature		Date of Birth		Name of voter typed or legibly printed.	Signature of person who witnessed and obtained voter's signature. DocuSigned by:	Date signature witnessed/ obtained	Assessment #
Patricia Lamonte	No	v 2, 2023	1 / (29 A	M CDT		Patricia Lamonte	Sergio Mesa	Nov 2, 2023 9	9:10 AM PDT
022166AECAD2471							115DB0A4DF5442F		
3									
4									
5									
6									
7									
8							14		
9									
10									
11						,			
12									
13									
14					v				
particular and a second a second and a second a second and a second a second and a second and a second and a	USE ONLY: Signatures ch	ecked by			Total # of Signatures on this page:	# of Valid Signature	# of In	valid Signatures	



PARISH OF TANGIPAHOA REGISTRAR OF VOTERS

ANDI L. MATHEU Registrar

P. O. Box 895 • Amite, LA 70422

TangiVotes.com
GeauxVote.com

facebook.com/TangiROV

Instagram.com/TangiVotes

October 23, 2023

Amanda Vito City of Hammond, Planning Coordinator vito_am@hammond.org 219 East Robert St, Hammond, LA 70401

In Re: Voter list for proposed annexation into Hammond City Limits

CERTIFIED LIST OF REGISTERED VOTERS

I, Andi Matheu, Registrar of Voters for the *Parish of Tangipahoa*, State of Louisiana, do hereby certify that there are ZERO registered voters residing in the area proposed to be annexed as of 10/23/2023.

Proposed Property: .747 acres in 22-6-7, E. Muscarello Ln., Assessment# 4836405

Signed in Amite, Louisiana this 23 day of October, 2023.

Andi Matheu Registrar of Voters Tangipahoa Parish

Attachment; 5 pg(s)



Phone: 985-634-2934

Email: info.maxbodin@gmail.com Location: 44052 W. Pleasant Ridge Rd.

Hammond, LA 70403

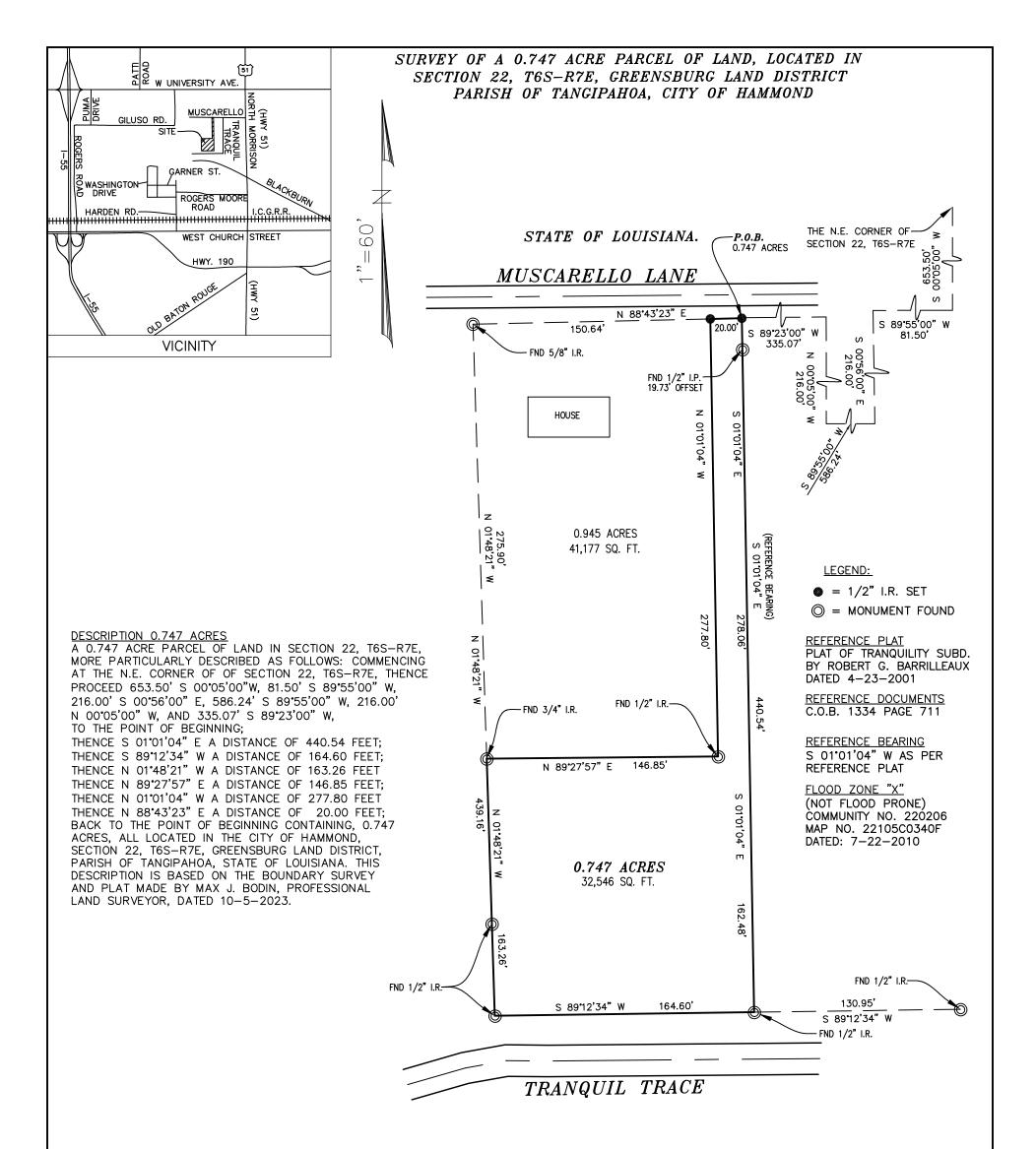
DESCRIPTION 0.747 ACRES

A 0.747 ACRE PARCEL OF LAND IN SECTION 22, T6S-R7E, MORE PARTICULARLY DESCRIBED AS FOLLOWS: COMMENCING AT THE N.E. CORNER OF SECTION 22, T6S-R7E, THENCE PROCEED 653.50' S 00°05'00"W, 81.50' S 89°55'00" W, 216.00' S 00°56'00" E, 586.24' S 89°55'00" W, 216.00' N 00°05'00" W, AND 335.07' S 89°23'00" W. TO THE POINT OF BEGINNING: THENCE S 01°01'04" E A DISTANCE OF 440.54 FEET: THENCE S 89°12'34" W A DISTANCE OF 164.60 FEET; THENCE N 01°48'21" W A DISTANCE OF 163.26 FEET THENCE N 89°27'57" E A DISTANCE OF 146.85 FEET; THENCE N 01°01'04" W A DISTANCE OF 277.80 FEET THENCE N 88°43'23" E A DISTANCE OF 20.00 FEET; BACK TO THE POINT OF BEGINNING CONTAINING, 0.747 ACRES, ALL LOCATED IN THE CITY OF HAMMOND. SECTION 22, T6S-R7E, GREENSBURG LAND DISTRICT. PARISH OF TANGIPAHOA, STATE OF LOUISIANA. THIS DESCRIPTION IS BASED ON THE BOUNDARY SURVEY AND PLAT MADE BY MAX J. BODIN, PROFESSIONAL LAND SURVEYOR, DATED 10-5-2023.

License No. 5237

Max Bodin, P.L.S.

LA. Reg. No. 5237



THIS SURVEY WAS PERFORMED BY MYSELF OR UNDER MY DIRECT SUPERVISION AND CONTROL AND REPRESENTS AN ACTUAL GROUND SURVEY AND REVISION OF A 0.747 ACRE TRACT OF LAND, CERTIFYING THAT NO ENCROACHMENTS WERE FOUND TO EXIST EITHER WAY ACROSS ANY PROPERTY LINES OTHER THAN SHOWN, ALL LOCATED IN SECTION 22, T6S-R7E, CITY OF HAMMOND GREENSBURG LAND DISTRICT, PARISH OF TANGIPAHOA, STATE OF LOUISIANA.

OCTOBER 05, 2023

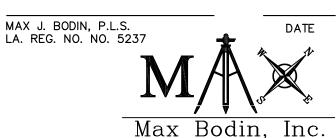
CERTIFICATION: THIS IS TO CERTIFY THAT THIS MAP IS MADE IN ACCORDANCE WITH LOUISIANA REVISED STATUTES 33:5051 AND CONFORMS TO ALL PARISH ORDINANCES GOVERNING THE SUBDIVISION OF LAND. THIS MAP IS MADE IN ACCORDANCE WITH THE STANDARDS OF PRACTICE FOR BOUNDARY SURVEYS AND IS CLASSIFIED AS A CLASS "C" SURVEY.

THIS PERIMETER SURVEY SHALL NOT CONSTITUTE A LEGAL OPINION OF TITLE, AND SHALL NOT BE RELIED UPON FOR THAT PURPOSE. THERE IS NO WARRANTY THAT IT CONFORMS TO A LEGAL TITLE AND WAS MADE SOLELY ACCORDING TO INFORMATION PROVIDED TO THE SURVEYOR. MADE AT THE REQUEST OF SERGIO MESA.

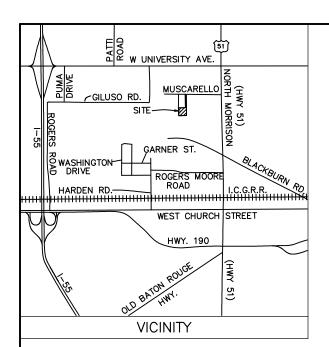
SURVEY FOR:

JAMES MARSHALL E. MUSCARELLO LANE HAMMOND, LOUISIANA

PRELIMINARY



Land Surveying & Consulting Engineers
44052 W. Pleasant Ridge Rd. Hammond, LA 70403
Phone: 225-368-7698



DESCRIPTION LOT-1

A 0.333 ACRE PARCEL OF LAND IN SECTION 22. T6S-R7E, MORE PARTICULARLY DESCRIBED AS FOLLOWS: COMMENCING AT THE N.E. CORNER OF OF SECTION 22, T6S-R7E, THENCE PROCEED 653.50' S 00°05'00"W, 81.50' S 89°55'00" W, 216.00' S 00° 56'00" E, 586.24' S 89° 55'00" W, 216.00' N 00°05'00" W, 335.07' TO THE POINT OF BEGINNING;

THENCE S 01°01'04" E A DISTANCE OF 440.54 FEET; THENCE S 89°12'34" W A DISTANCE OF 55.00 FEET; THENCE N 01°01'04" W A DISTANCE OF 162.73 FEET; THENCE N 89°27'57" E A DISTANCE OF 35.00 FEET; THENCE N 01°01'04" W A DISTANCE OF 277.80 FEET; THENCE N 88°43'23" E A DISTANCE OF 20.00 FEET; BACK TO THE POINT OF BEGINNING CONTAINING, 0.333 ACRES, ALL LOCATED IN THE CITY OF HAMMOND, SECTION 22, T6S-R7E, GREENSBURG LAND DISTRICT, PARISH OF TANGIPAHOA, STATE OF LOUISIANA. THIS DESCRIPTION IS BASED ON THE BOUNDARY SURVEY AND PLAT MADE BY MAX J. BODIN, PROFESSIONAL LAND SURVEYOR, DATED 10-5-2023.

DESCRIPTION LOT-2

A 0.2056 ACRE PARCEL OF LAND IN SECTION 22, T6S-R7E, MORE PARTICULARLY DESCRIBED AS FOLLOWS: COMMENCING AT THE N.E. CORNER OF OF SECTION 22, T6S-R7E, THENCE PROCEED 653.50' S 00°05'00"W, 81.50' S 89°55'00" W, 216.00' S 00° 56'00" E, 586.24 S 89° 55'00" W, 216.00' N 00°05'00" W, 335.07' S 89°23'00" W, 278.06' AND 55.00'S 89°27'57" W, TO THE POINT OF BEGINNING;

THENCE S 01°01'04" E A DISTANCE OF 162.73 FEET; THENCE S 89°12'34" W A DISTANCE OF 55.00 FEET; THENCE N 01°01'04" W A DISTANCE OF 162.98 FEET; THENCE N 89'27'57" E A DISTANCE OF 55.00 FEET; BACK TO THE POINT OF BEGINNING CONTAINING, 0.2056 ACRES, ALL LOCATED IN THE CITY OF HAMMOND, SECTION 22, T6S-R7E, GREENSBURG LAND DISTRICT, PARISH OF TANGIPAHOA, STATE OF LOUISIANA. THIS DESCRIPTION IS BASED ON THE BOUNDARY SURVEY AND PLAT MADE BY MAX J. BODIN, PROFESSIONAL LAND SURVEYOR, DATED 10-5-2023.

DESCRIPTION LOT-3

A 0.2086 ACRE PARCEL OF LAND IN SECTION 22 T6S-R7E, MORE PARTICULARLY DESCRIBED AS FOLLOWS: COMMENCING AT THE N.E. CORNER OF OF SECTION 22, T6S-R7E, THENCE PROCEED 653.50' S 00°05'00"W, 81.50' S 89°55'00" W, 216.00' S 00° 56'00" E, 586.24' S 89° 55'00" W, 216.00' N 00°05'00" W, 335.07' S 89°23'00" W, 278.06' AND 110.00'S 89°27'57" W, TO THE POINT OF BEGINNING;

THENCE S 01°01'04" E A DISTANCE OF 162.98 FEET; THENCE S 89"12'34" W A DISTANCE OF 54.60 FEET; THENCE N 01°48'21" W A DISTANCE OF 163.26 FEET;
THENCE N 89°27'57" E A DISTANCE OF 56.84 FEET;
BACK TO THE POINT OF BEGINNING CONTAINING, 0.2086 ACRES, ALL LOCATED IN THE CITY OF HAMMOND, SECTION 22, T6S-R7E, GREENSBURG LAND DISTRICT, PARISH OF TANGIPAHOA, STATE OF LOUISIANA. THIS DESCRIPTION IS BASED ON THE BOUNDARY SURVEY AND PLAT MADE BY MAX J. BODIN, PROFESSIONAL LAND SURVEYOR, DATED 10-5-2023.

THIS SURVEY WAS PERFORMED BY MYSELF OR UNDER MY DIRECT SUPERVISION AND CONTROL AND REPRESENTS AN ACTUAL GROUND SURVEY AND REVISION OF A 0.619 ACRE TRACT OF LAND, CERTIFYING THAT NO ENCROACHMENTS WERE FOUND TO EXIST EITHER WAY ACROSS ANY PROPERTY LINES OTHER THAN SHOWN, ALL LOCATED IN SECTION 22, T6S-R7E, CITY OF HAMMOND GREENSBURG LAND DISTRICT, PARISH OF TANGIPAHOA, STATE OF LOUISIANA.

OCTOBER 05, 2023 CERTIFICATION: THIS IS TO CERTIFY THAT THIS MAP IS MADE IN ACCORDANCE WITH LOUISIANA REVISED STATUTES 33:5051 AND CONFORMS TO ALL PARISH ORDINANCES GOVERNING THE SUBDIVISION OF LAND. THIS MAP IS MADE IN ACCORDANCE WITH THE STANDARDS OF PRACTICE FOR BOUNDARY SURVEYS AND IS CLASSIFIED AS A CLASS "C" SURVEY.

THIS PERIMETER SURVEY SHALL NOT CONSTITUTE A LEGAL OPINION OF TITLE, AND SHALL NOT BE RELIED UPON FOR THAT PURPOSE, THERE IS NO WARRANTY THAT IT CONFORMS TO A LEGAL TITLE AND WAS MADE SOLELY ACCORDING TO INFORMATION PROVIDED TO THE SURVEYOR. MADE AT THE REQUEST OF JAMES MARSHALL.

SURVEY FOR:

JAMES MARSHALL E. MUSCARELLO LANE HAMMOND, LOUISIANA

RESUVBIDIVISION OF A 0.747 ACRE PARCEL OF LAND, LOCATED IN SECTION 22, T6S-R7E, GREENSBURG LAND DISTRICT, PARISH OF TANGIPAHOA, CITY OF HAMMOND, STATE OF LOUISIANA.

DATED 4-23-2001 REFERENCE DOCUMENTS C.O.B. 1334 PAGE 711 REFERENCE BEARING S 01'01'04" W AS PER REFERENCE PLAT FLOOD ZONE "X' (NOT FLOOD PRONE) COMMUNITY NO. 220206

56.84

P.O.B.

LOT-3

9,088 S.F.

0.2086 AC.

54.60

FND 1/2" I.R.

% LOT-3

163

.48'21"

REFERENCE PLAT

PLAT OF TRANQUILITY SUBD. BY ROBERT G. BARRILLEAUX THE N.E. CORNER OF SECTION 22, T6S-R7E FND 1/2" I.P. 19.73' OFFSET P.O.B.LOT-1 N 88°43'23" E 20.00 S 89°55'00" 89°23'00" W 81.50 335.07 S 01.01 00°56′ 216.(MAP NO. 22105C0340F DATED: 7-22-2010 z 00**'**05'00" 216.00' 04 ≤ REFERENCE BEARING) S 01°01'04" E FND 1/2" I.R. -FND 3/4" I.R. N 89°27'57" E 146.84' 20' 35.00 55.00 P.O.B. LOT-2 LOT-18,957 S.F. 14,501.9 S.F 0.333 AC. 0.2056 AC. Z S 162. 01**°**01 으 162.)1°01 1°01 162. 1°01 162. .98' 73' 74" 6,84 LEGEND: ≶ ≤ ш = 1/2" I.R. SET = FOUND CORNER -FND 1/2" I.R. FND 1/2" I.R.-55.00' 130.95 55.00

TRANQUIL TRACE

S 89°12'34"

APPROVED CITY OF HAMMOND CITY PLANNER/BUILDING OFFICIAL DATE PLANNING COMMISSION DATE **OWNER** DATE JAMES MARSHALL

<u>CITY OF HAMMOND NOTES</u> ZONE RS-3 **BUILDING SETBACKS** FRONT/REAR 10' SIDE STREET 8 SIDE INTERIOR 5'

S 89°12'34" W

FND 1/2" I.R.

<u>NOTES</u> OWNER NAME **MARSHALL LOCATION** HAMMOND, LA TOTAL ACREAGE 0.619 ACRES TOTAL TRACTS 3 LOTS

PRELIMINARY

MAX J. BODIN, P.L.S. LA. REG. NO. NO. 5237

DATE

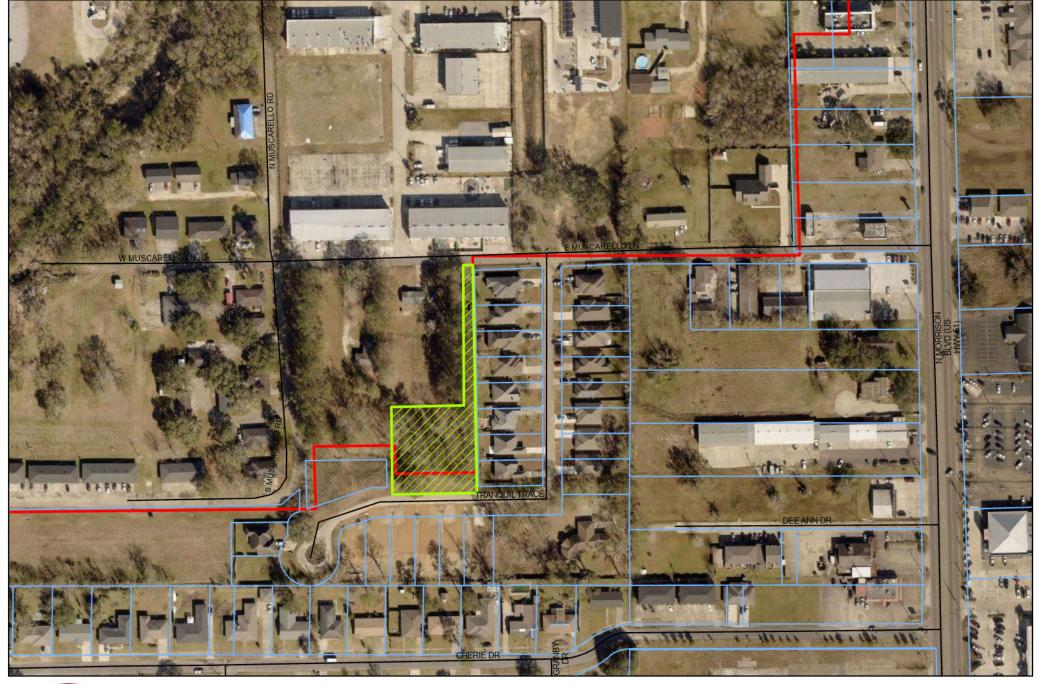


Land Surveying & Consulting Engineers 44052 W. Pleasant Ridge Rd. Hammond, LA 70403 Phone: 225-368-7698













Tranquil Trace Annexation Z-2023-10-00128

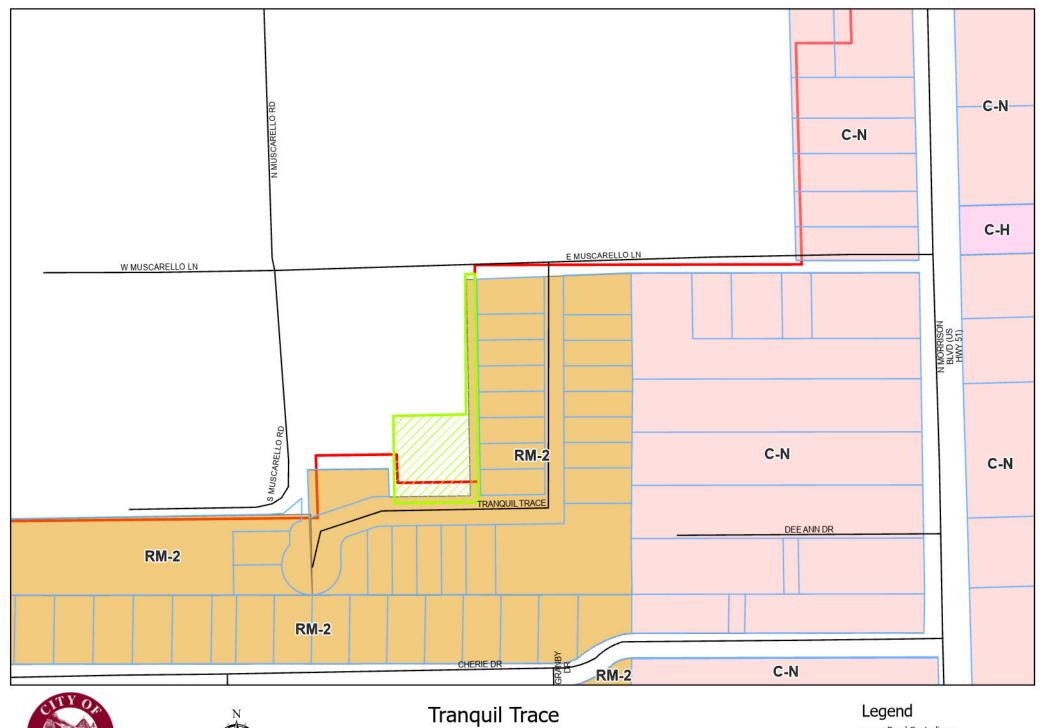
0 40 80 160 US Feet

Legend

--- Road Centerlines

Case Parcel

City Lots
City Limits







Annexation Z-2023-10-00128

0 40 80 160 US Feet

Legend
Road Centerlines
Case Parcel
City Lots
City Limits

- b. Accessory Places of Worship Uses that are not considered a nuisance to the neighborhood.
- c. Raising and keeping of domestic animals but not on a commercial basis or on a scale objectionable to neighboring property owners.

D. RS-5

The RS-5 District is primarily a single-family dwelling residential district that also may include noncommercial uses generally associated with family residential areas.

A. Allowed Uses

- 1. Detached Single-Family Dwelling (including modular without chassis)
- 2. Gardens, growing of crops (noncommercial)
- 3. Parks and Open Space
- 4. Minor utilities
- 5. Civic Uses
- 6. Guest House
- 7. Cemeteries and/or Memorial Gardens

B. Conditional Uses

1. Day Care Facility

C. Accessory Uses

- 1. Home Occupations
- 2. Vegetable and Flower Gardens
- 3. Private Garages
- 4. Tennis court, swimming pools, garden houses, tool sheds, pergolas, barbecue ovens and similar uses customary accessory to residential uses
- 5. Accessory Places of Worship Uses that are not considered a nuisance to the neighborhood.
- 6. Raising and keeping of domestic animals but not on a commercial basis or on a scale objectionable to neighboring property owners.

D. RS-3

The RS-3 District is primarily a single-family dwelling residential district that also may include noncommercial uses generally associated with family residential areas.

A. Allowed Uses

- 1. Detached Single-Family Dwelling (including modular without chassis)
- 2. Gardens, growing of crops (noncommercial)
- 3. Parks and Open Space
- 4. Minor utilities
- 5. Civic Uses
- 6. Guest House
- 7. Cemeteries and/or Memorial Gardens

B. Conditional Uses

1. Day Care Facility

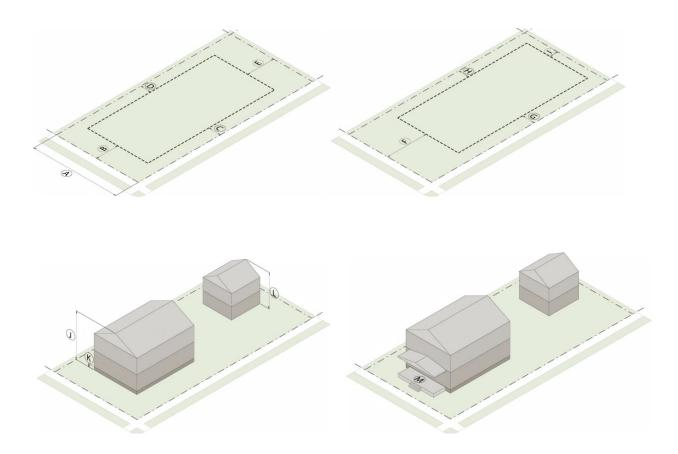
C. Accessory Uses

- 1. Home Occupations
- 2. Vegetable and Flower Gardens
- 3. Private Garages
- 4. Tennis court, swimming pools, garden houses, tool sheds, pergolas, barbecue ovens and similar uses customary accessory to residential uses
- 5. Accessory Places of Worship Uses that are not considered a nuisance to the neighborhood.

6.3 Building Types

6.3.1 Single-Family Residential Building Types

A. Single-Family House



		RS-11 RS-11.A	RS-8	RS-5	RS-3
	Project				
	Area (min acres)	n/a	n/a	n/a	n/a
	Common Open Space (min)	n/a	n/a	n/a	n/a
	Gross Density (max units/acre)	3.75	5.5	6.5	14.5
	Lot				
	Area (min square feet)	11,250	8,000	5,000	3,000
	Building Coverage (max)	40%	45%	50%	65%
Α	Width (min)	75'	65'	50'	40'
	Principal Structure Setbacks				
В	Front (min)	25'	25'	25'	10'
С	Side, street (min)	15'	15'	10'	8'
D	Side, interior (min)	10'	10'	5'	5'
E	Rear (min)	15'	15'	10'	10'
	Accessory Structure Setbacks				
F	Behind front façade of principal structure (min)	10'	10'	10'	10'
G	Side, street (min)	15'	15'	10'	8'
Н	Side, interior (min)	10'	10'	5'	5'
ı	Rear, common lot line (min)	10'	10'	10'	5'
	Principal Structure Height				
J	Stories (max)	2	2	2	2
J	Feet (max)	35'	35'	35'	35'
K	Ground story elevation (min)	12"	12"	12"	12"
	Bulk Plane				
	Bulk Plane abutting RS-district (1:1 above 40'	n/a	n/a	n/a	n/a
	Accessory Structure Height				
L	Stories (max)	2	2	2	2
L	Feet (max)	30'	30'	30'	30'
	Building Entrance				
M	Street facing entrance required	yes	yes	yes	yes
	Building Elements Allowed				
	Gallery				
	Awning	•	•	•	•
	Double gallery				
	Porch, stoop	•	•	•	•
	Balcony	•	•	•	•

[•] Ground Story Elevation is above Base Flood Elevation

6. Raising and keeping of domestic animals but not on a commercial basis or on a scale objectionable to neighboring property owners.

6.1.2 Residential Multi-Family

The Residential Multi-Family Districts are intended to accommodate existing or proposed development where the land use pattern is a mix of single-family, two-family, and multi-family housing in order to provide for the integration of single-family, two-family, and multi-family together.

A. RM-2

The RM-2 District in intended to accommodate existing and proposed development where land use pattern is a mix of single-family and two-family housing. The RM-2 district is intended to provide for the integration of single-family and two-family housing together. The RM-2 district allows buildings up to two stories in height.

A. Allowed Uses

- 1. Detached Single-Family Dwelling (including modular without chassis)
- 2. Attached House
- 3. Gardens growing of crops (noncommercial)
- 4. Parks and Open Space
- 5. Minor Utilities
- 6. Civic Uses
- 7. Guest House
- 8. Cemeteries and/or Memorial Gardens

B. Conditional Uses

- 1. Day Care Facility
- 2. Bed and Breakfast
- 3. Major Utilities

C. Accessory Uses

- 1. Home Occupations
- 2. Vegetable and Flower Gardens
- 3. Private Garages
- 4. Tennis court, swimming pools, garden houses, tool sheds, pergolas, barbecue ovens and similar uses customary accessory to residential uses
- 5. Accessory Places of Worship uses that are not considered a nuisance to the neighborhood.
- 6. Raising and keeping of domestic animals but not on a commercial basis or on a scale objectionable to neighboring property owners.
- 7. Single attached accessory apartment. No more than one such unit per lot.

B. RM-3

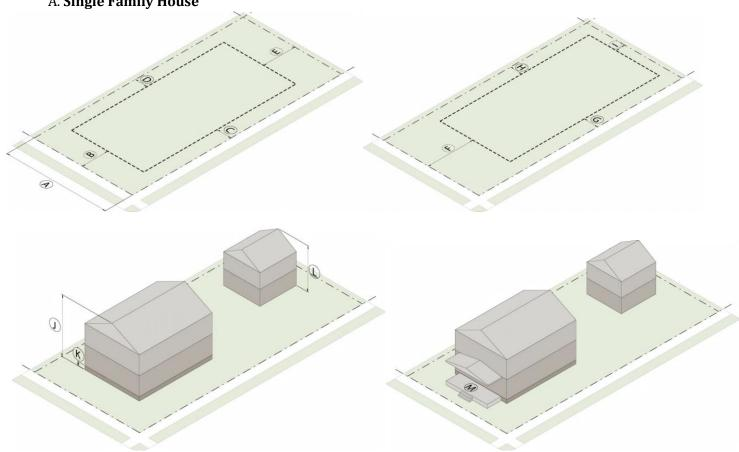
The RM-3 District in intended to accommodate existing and proposed development where land use pattern is a mix of single-family, two-family, and multi-family housing. The RM-3 district is intended to provide for the integration of single-family, two-family, and multi-family housing together. The RM-3 district allows buildings up to three stories in height.

A. Allowed Uses

- 1. Detached Single-Family Dwelling (including modular without chassis)
- 2. Attached House
- 3. Apartments (multi-family dwelling)
- 4. Gardens growing of crops (noncommercial)
- 5. Parks and Open Space
- 6. Minor Utilities

6.3.2 Residential Multi-Family Building Types

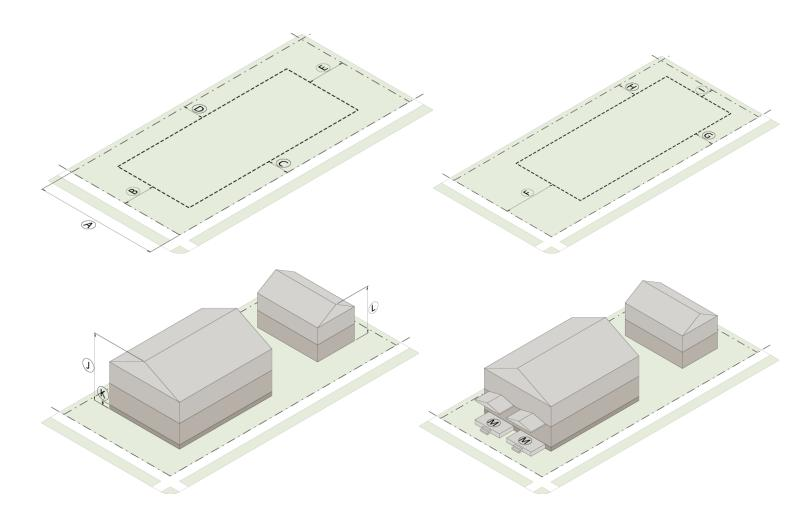
A. Single Family House



		RM-2	RM-3
	Project		
	Area (min acres)	n/a	n/a
	Common Open Space (min)	n/a	n/a
	Gross Density (max units/acre)	7.25	7.25
	Lot		
	Area (min square feet)	5,000	5,000
	Building Coverage (max)	45%	45%
Α	Width (min)	45'	45'
	Principal Structure Setbacks		
В	Front (min)	20'	20'
C	Side, street (min)	10'	10'
D	Side, interior (min)	5'	5'
Ε	Rear (min)	20'	20'
	Accessory Structure Setbacks		
F	Behind front façade of principal structure (min)	10'	10'
G	Side, street (min)	10'	10'
н	Side, interior (min)	5'	5'
1	Rear, common lot line (min)	10'	10'
	Principal Structure Height		
J	Stories (max)	2	3
J	Feet (max)	35'	45'
Κ	Ground story elevation (min)	12"	12"
	Bulk Plane		
	Bulk Plane abutting RS-district (1:1 above 40'	yes	yes
	Accessory Structure Height		
L	Stories (max)	2	2
L	Feet (max)	30'	30'
	Building Entrance		
М	Street facing entrance required	yes	yes
	Building Elements Allowed		
	Gallery		
	Awning	•	•
	Double gallery		
	Porch, stoop	•	•
	Balcony	•	•

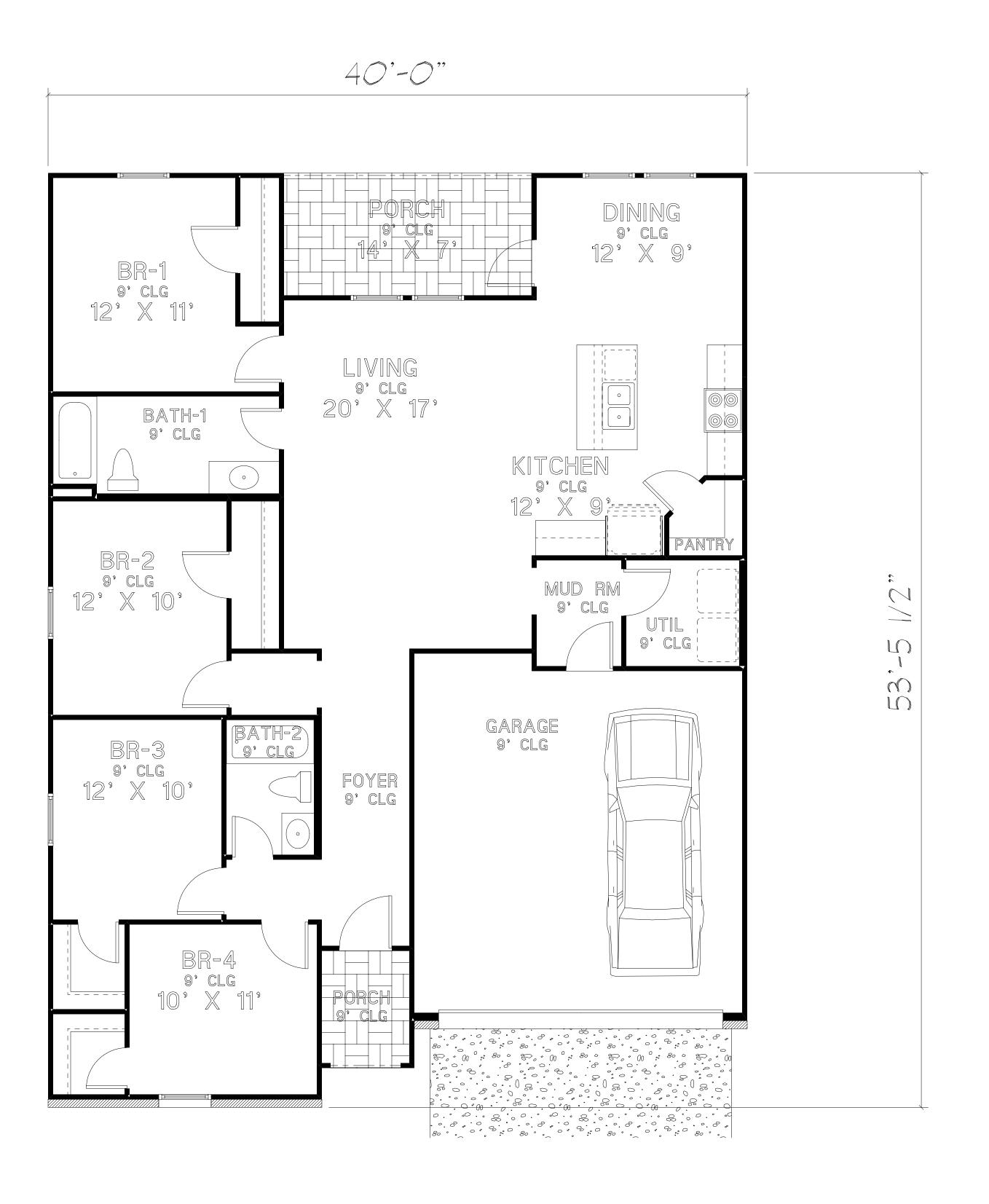
Ground Story Elevation is above Base Flood Elevation

B. Attached House



		RM-2	RM-3
	Project		
	Area (min acres)	n/a	n/a
	Common Open Space (min)	n/a	n/a
	Gross Density (max units/acre)	7.25	15
	Lot		
	Area (min square feet)	10,000	8,000
	Building Coverage (max)	55%	55%
Α	Width (min)	55'	45'
	Principal Structure Setbacks		
В	Front (min)	25'	20'
С	Side, street (min)	10'	10'
D	Side, interior (min)	5'	5'
Е	Rear (min)	25'	20'
	Accessory Structure Setbacks		
F	Behind front façade of principal structure (min)	10'	10'
G	Side, street (min)	10'	10'
Н	Side, interior (min)	5'	3'
ı	Rear, common lot line (min)	10'	5'
	Principal Structure Height		
J	Stories (max)	2	3
J	Feet (max)	35'	45'
K	Ground story elevation (min)	12"	12"
	Bulk Plane		
	Bulk Plane abutting RS-district (1:1 above 40')	yes	yes
	Accessory Structure Height		
L	Stories (max)	2	2
L	Feet (max)	30'	30'
	Building Entrance		
М	Street facing entrance required	yes	yes
	Building Elements Allowed		
	Gallery		
	Awning	•	•
	Double gallery		
	Porch, stoop	•	•
	Balcony		•

Ground Story Elevation is above Base Flood Elevation



DesignTech Residential Planners, Inc. St. Tammany Parish, LA.

CODE	LIVING	AREA U. B.	INDEX
A4	1512	2037	129

www.designtechuss.com
C Copyright 2023 an unpublished work by DesignTech Residential Planners, Inc.
AILL RIGHTS RESERVED.



Photo of house similar to what Mr. Marshall proposes to build. All three single-family houses will be similar to what is currently at 45548 Tranquil Trace for reference.